Vulnerability of homegarden Systems to climate change and its impact on food security in South Asia







Faculty of Agriculture, University of Peradeniya, Sri Lanka
Department of Agriculture Peradeniya, Sri Lanka
Department of Meteorology, Colombo, Sri Lanka
Bangabandhu Sheikh Mujibur Rahman Agricultural University, Bangladesh
Jadavpur university, West Bengal, India
APN and the National Science Foundation of USA

APN Media Visit: 13-14 July 2016
Faculty of Agriculture, University of Peradeniya, Sri Lanka







Asia-Pacific Network for Global Change Research

"Vulnerability of Homegarden Eco-Systems to Climate Change and Its Impacts on Food Security in South Asia"

Buddhi Marambe (Sri Lanka)

Jeevika Weerahewa (Sri Lanka)

Gamni Pushpakumara (Sri Lanka)

Pradeepa Silva (Sri Lanka)

Ranjith Punyawardena (Sri Lanka)

Sarath Premalal (Sri Lanka)

Giashuddin Miah (Bangladesh)

Joyashree Roy (India)

Sebak Jana (India)





Climate change in Sri Lanka



- Slow & continuous rise of ambient temperature (0.01 – 0.03 °C per year)
- Frequent occurrence of extreme weather events
 - Droughts & floods: increased
 - High intensity rains Land slides : increased
 - Tornado type winds : increased
 - Intense lightning strikes: increased
 - Total number of dry days : increased
 - Warm days : increased
 - Number of cold nights/comfort nights: decreased

Marambe et al. (2012, 2013, 2015), Punyawardena et al (2010, 2013,), Punyawardena and Premalal (2013)

Justification

- Climate Change
- Extreme weather events
- Wet areas getting wetter and dry areas getting drier
- Serious implications for food production
- South Asian Agriculture mostly affected with a large number of small farmers of which majority live under poverty.
- Sri Lanka, India and Bangladesh highly exposed and highly sensitive to climate change (ADB, 2009)
- A significant component of the small holdings in the region is represented by HG farming systems
- In 2014, about 14.3% of the total extent of the country has been occupied by HGs, which has continued to grow at an annual rate of 1.6%.

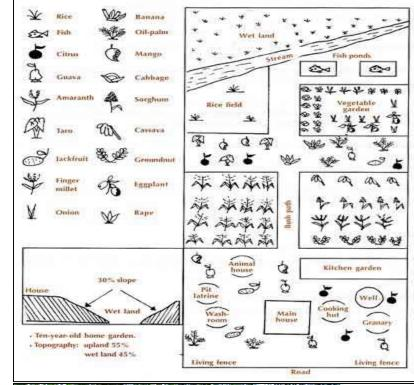


Homegarden (HG)

"a complex sustainable land use system that combines multiple farming components of the homestead, and provides environmental services, household needs, and employment and income generation opportunities to the households".

(such as annual and perennial crops, livestock and occasionally fish)

(Weerahewa et al 2012)





Homegardens and Food Security

- Homegardening would increase crop production during adverse climate conditions (UNFCCC, 2008)
- Food security in rural South Asia and food production in HGs is intrinsically related and hence, climate change may have significant implications on food security (Marambe et al, 2012; Pushpakumara et al, 2012)







Asia-Pacific Network for Global Change Research

Objective

 To assess the changes in the composition of HGs in selected villages in Sri Lanka, Bangladesh and India under a variable and changing climate and its impact on household food security









14-15 September 2010







15-16 June 2011

Climatic zones of Sri Lanka with locations of the study

Wet Zone = > Annual Rainfall 2500 Intermediate Zone = Annual Rainfall 1750 - 2500 Dry Zone = < Annual Rainfall 1750 0 MULLATIVU _VAVUNIYA **DRY ZONE** TRINCOMALEE KW ANURADHAPURA **SK** * POLONNARUWA BATTICALOA PG NTERMEDIATE ZONE GAMPAHA BADULLA COLOMBO NUWARA ELIYA WET ZONE RATHNAPURA KALUTARA

Study sites

Number of households surveyed

Keeriyagaswewa – 59 Siwalakulama – 30 Pethiyagoda – 59





Study Sites

India – West engal

Name of the villages	Climate Zone	Number of Households Surveyed	GPS position
Ledagamar		74	Lat: 22.833 Long: 87.323
Keshia	Sub Humid	26	Lat: 22.804 Long: 87.329



Study Sites

Bangladesh

Name of the villages	Climate Zone	Number of Households Surveyed	GPS position
Borjona-bd	Subtropical	20	24.3º -24.16º N
Nakasini-bd	Monsoon	20	90.3 ⁰ – 90.42 ⁰ E
Koroli-bd	Region	20	
Goshaigao-bd	(Central south	20	
Tatulia-bd	zone at country	20	
Charbaria-bd	perspective)	20	



Data collection

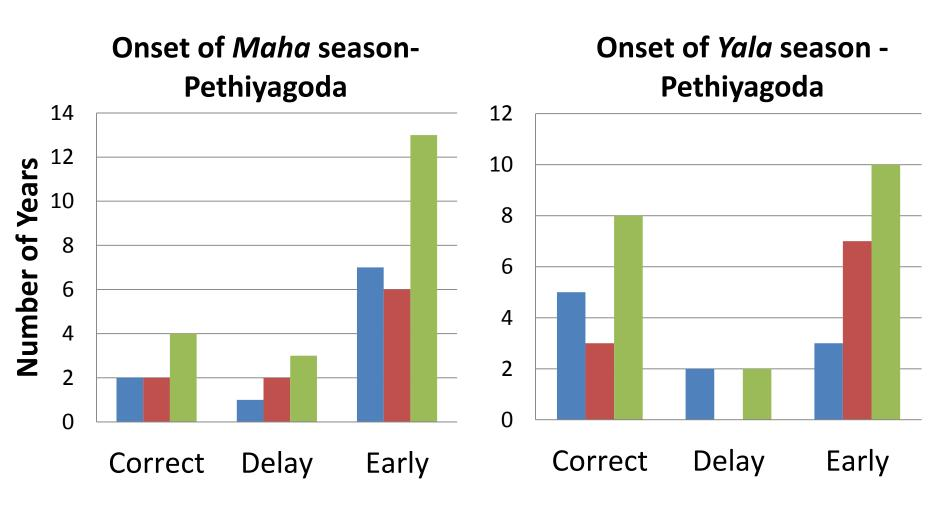
- Historical Climate data Met. Department
 - Trend analysis (av. annual min & max temperatures and annual rainfall) for the entire data set of 50 years (1961 to 2010).
- Household Survey Questionnaire
 - Changes made to the HGs during the past 20 years and on adaptation strategies.
 - Changes made in HGs during the past 20 years with regard to crops, woody trees, naturally grown plants, and domestic animals.

Vulnerability Assessments of HGs

- food consumption pattern (dependence on HG vs. market)
- plant and animal species composition
- ecological information
- production from plants and animals
- diseases outbreaks
- shift of flowering and fruiting
- adjustment to cultivation practices, and
- marketing information

Onset of Rains



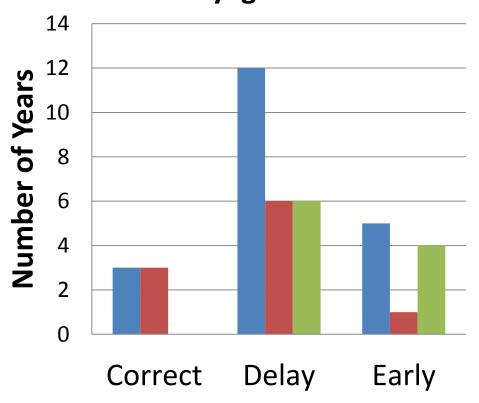


the Maha and Yala season has started early in the majority of occasions (1991-2010)

Onset of Rains – LCDZ

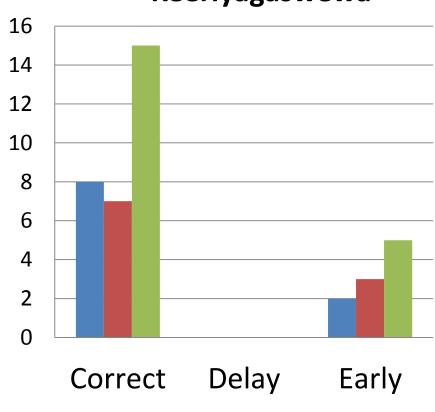


Onset of *Maha season* - Keeriyagaswewa



the *Maha* season has not been set on time in 85 % of the occasions (1991-2010)

Onset Yala season - Keeriyagaswewa



the *Yala* season has mostly set on time (1991-2010)

Adaptation Strategies

 The specific adaptation strategies used by the homegardeners in the study sites were


- (a) changing planting date
- (b) changing agronomic practices such as fertilization, and pest control
- (c) changing technology such as use of new varieties/breeds, irrigation, etc.
- (d) use of soil and water conservation measures

Food Security – HGs

- The HGs were occupied by more nutritional and dense stands of tree species.
- In Sri Lanka, Cloves, Nutmeg and Durian are the main income generator where 87-100% of the harvest is sold











Conclusions – Comparison of Countries

- Sri Lanka bimodel rainfall pattern (North east and South west monsoons)
- Bangladesh and India Unimodel rainfall distribution (only South west monsoon is effective)
- Sri Lanka sites (two cultivating seasons)
 Yala (March to August) and Maha (September to February)
- Bangladesh site (two cultivating seasons)
 Kharif I (mid March to mid July) and Kharif II (mid July mid Oct)
- India site (one major agriculture season)
 Kharif (July to October)

(farmers in Bangladesh have opted to make use of the non-monsoonal stormy rains received during mid-March to early or mid-July from the Western disturbances as *Kharif 1* growing season).

Conclusions – Comparison of Countries

 The rate of rise in night-time minimum temperature was more pronounced than the daytime maximum temperature in all study sites during 1961-2010

 The onset of cultivating seasons and seasonal rainfall have varied considerably (p<0.05) during 1991-2010 within and among the study sites.

 The homegardeners who perceived changes in climate were more adaptable to climate changes.

Conclusions – Comparison of Countries

- Only 18% HGs in Sri Lankan sites had crops-farm animals integration (at least one breed of cattle)
- 85% HGs in Bangladesh site and 63% HGs in Indian site comprised of at least two species of farm animals in addition to crops.











Thank You